World Trade Center Amended General Project Plan City Planning Commission Review




Department of City Planning
The City of New York

NYC's Vision for Lower Manhattan


Outlined 3 types of investments the public sector must make;

- 1. Connect Lower Manhattan to the world around it
- 2. Build new neighborhoods
- 3. Create public places that make Lower Manhattan one of the most appealing places in the world





Reinforce Lower Manhattan's position as a premier financial district





VIEW LOOKING SOUTH ALONG WATER STREET

1. Connect Lower Manhattan

- Airport Access
- New PATH Terminal
- Fulton Street Transit Center
- Ferry Terminals
- South Ferry Station
- Bus Parking Facility

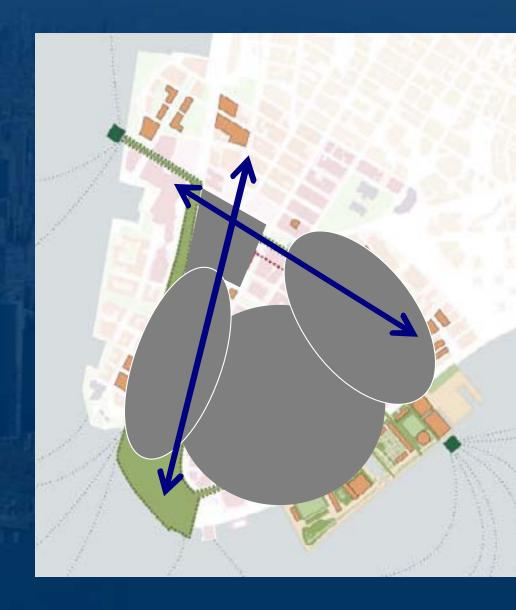


2. Build New Neighborhoods

Fulton Street – LM's prime east west arts and transit corridor can be "main street" to a new community

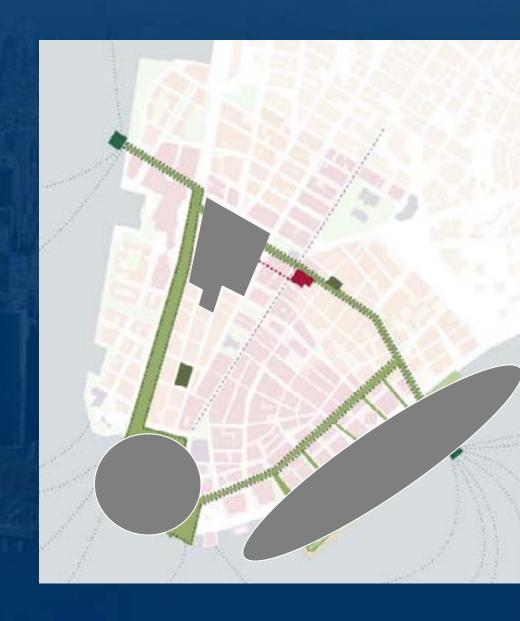
Greenwich South – a new park over the tunnel entrance can provide a new neighborhood center

Financial District - Reinforce and support the existing financial core



3. Create Public Places

- East River Waterfront
- -West Street Improvements
- Water Street Corridor
- Fulton Market Square
- Greenwich Square
- Battery Park



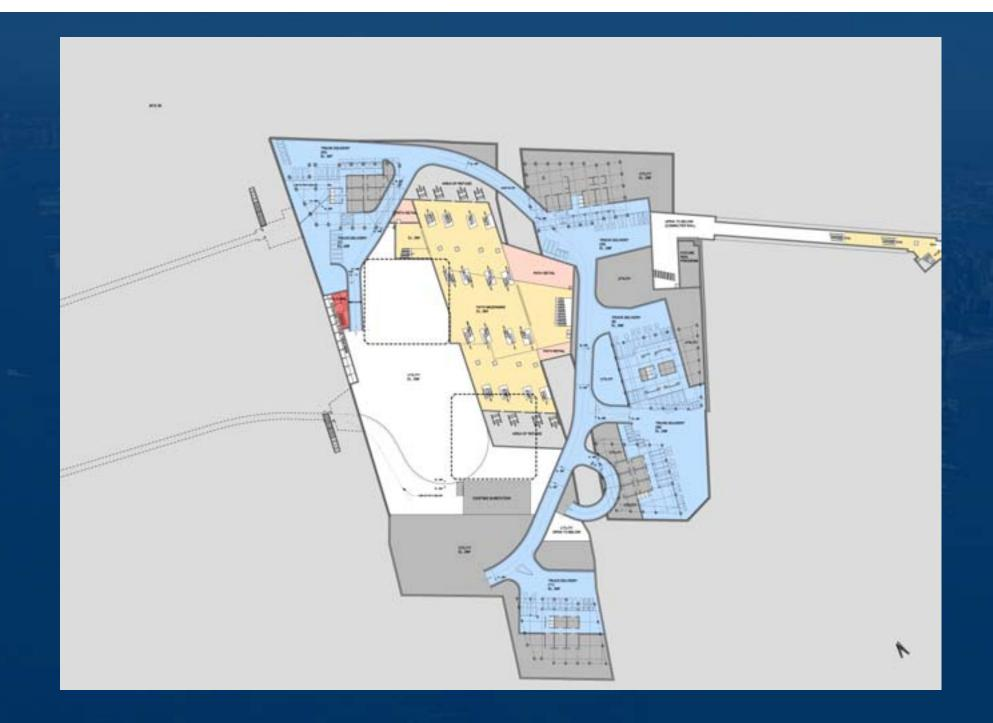
























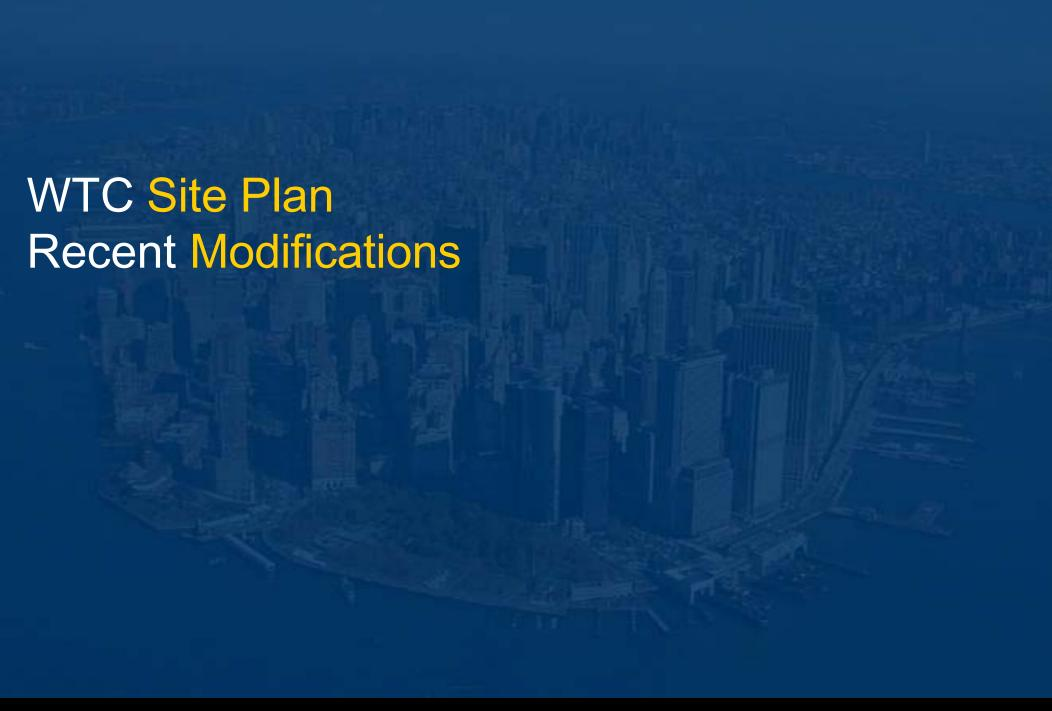




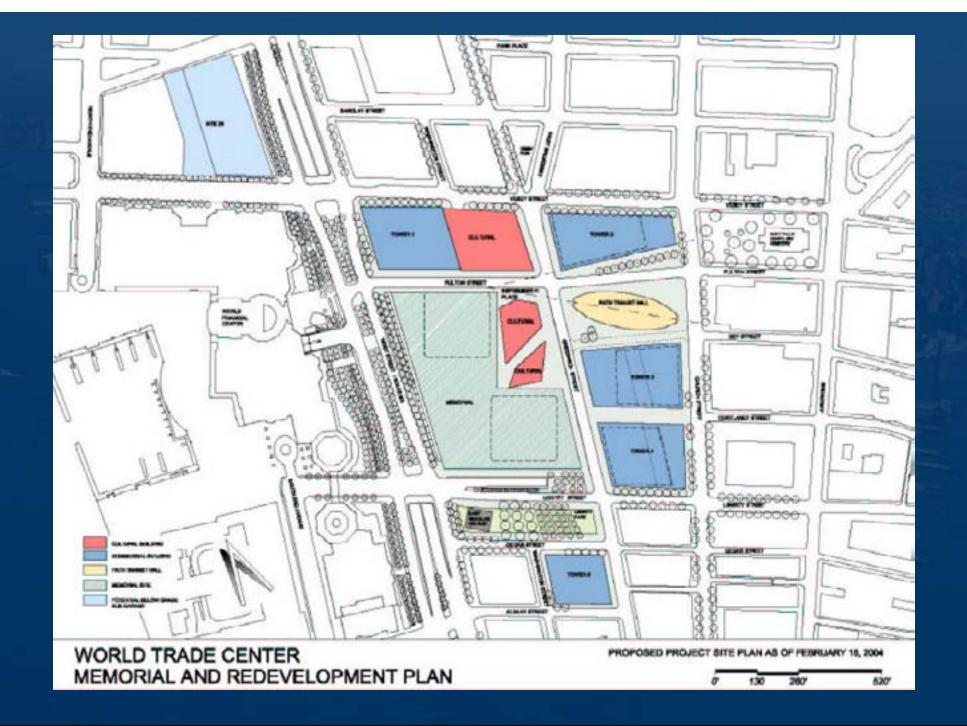























View From the South East









Key Urban Design Issues

Public Realm and Open Space:

Reintegrating the Site with Lower Manhattan

Commercial and Cultural Program:

Creating an Appropriate Pedestrian Experience

Traffic and Transportation:

Comprehensive Lower Manhattan Street Management

Infrastructure: *Managing the User's Needs*

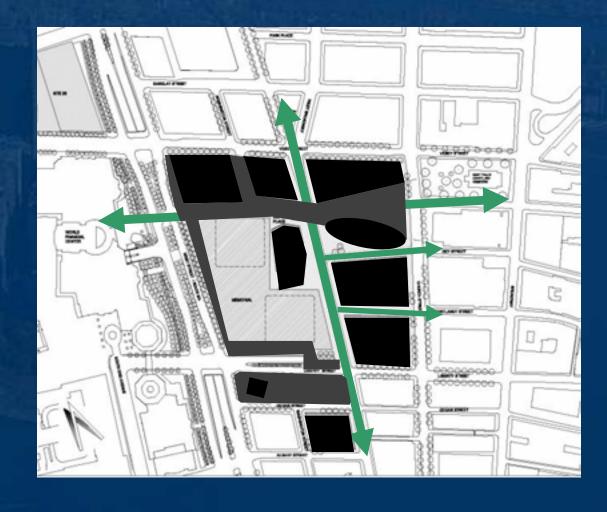






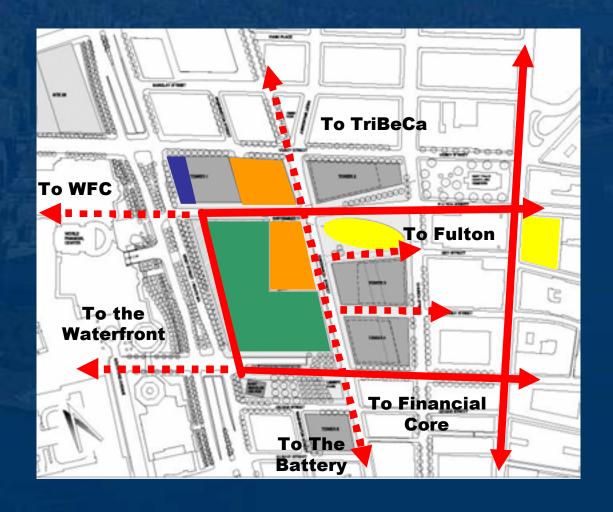
Open Space Network and Connections

- Extend Dey and
 Cortlandt Street as
 Real Streets Through
 the Site
- Cultural buildings and uses shall have adjacent open space



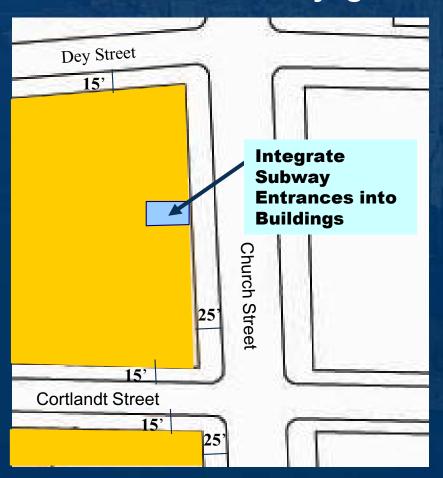
Pedestrian Flow Through the WTC

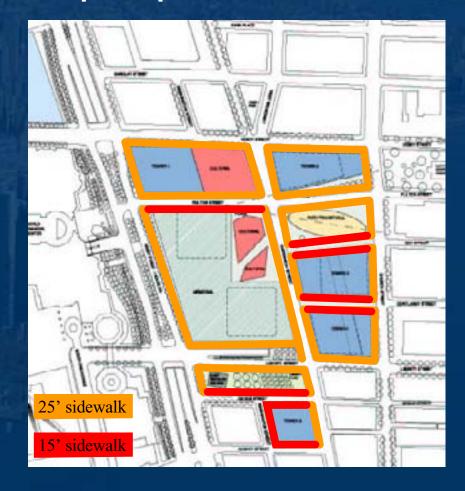
- Fulton StreetRetail & Transit corridor
- Liberty StreetWaterfront connection
- Greenwich StreetNeighborhood connection



Sidewalks

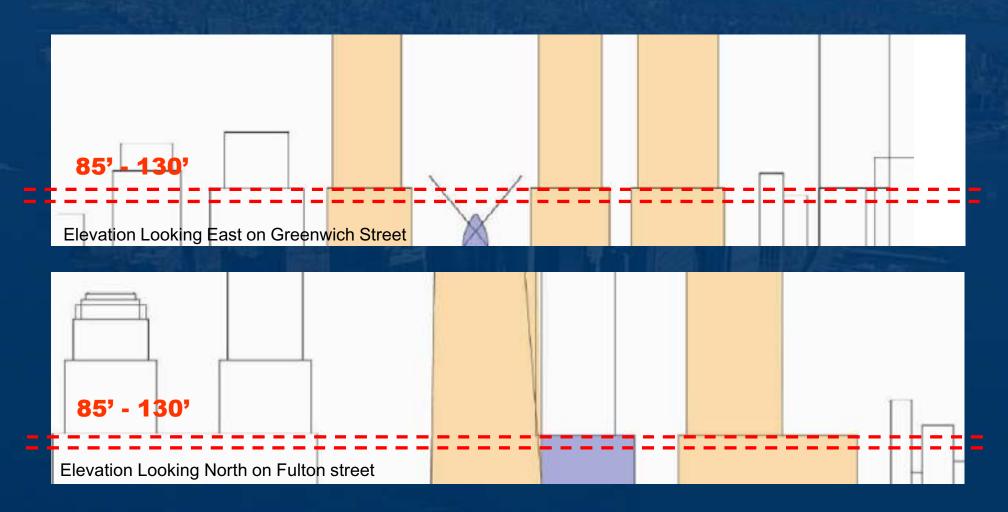
- 25' wide on Primary streets, 15' on Secondary streets
- No escalators or skylights in public open spaces





Street walls

85'-130' required for commercial buildings



Setbacks



View Looking South on Greenwich Street Without setbacks



View Looking South on Greenwich Street With 15' setback at 125'

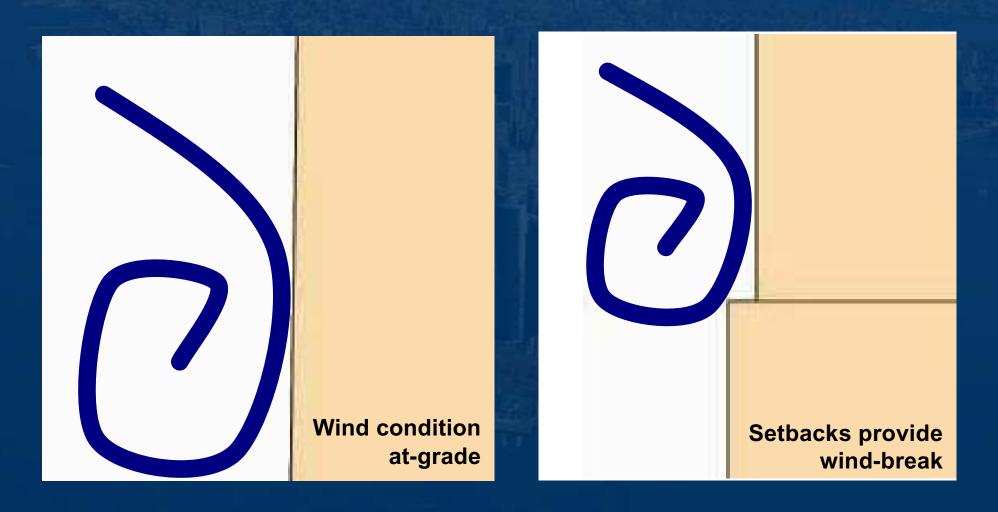


Setbacks

15' minimum for commercial buildings



Setbacks



Design Flexibility for Cultural Buildings

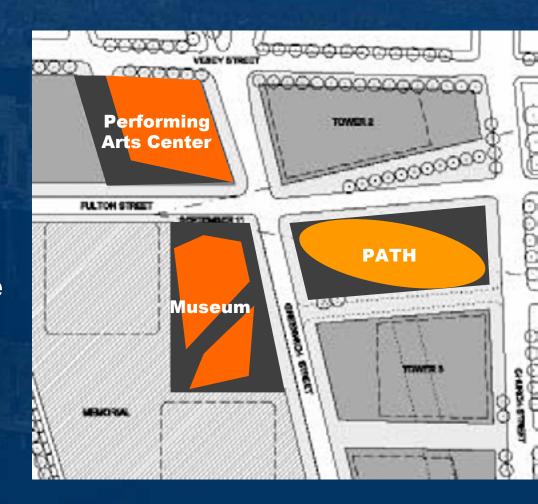






Cultural & Public Buildings

- Cultural program must be further established before further development
- Minimum 30' separation between cultural buildings and commercial structures
- Provide adequate open Space adjacent to cultural & public buildings




Pedestrian Conditions at Grade

- Sidewalks should approximate pre-WTC Grades
- No blank retaining walls
- Provide streetscape transition between level changes
- Do not obscure view corridors with grade changes



Pedestrian Conditions at Grade Security Impacts

- Required security devices shall be integrated with streetscape elements
- Retractable bollards shall be used instead of delta barriers in streets
- Placement of security devices shall not impede pedestrian flow
- Street management shall be coordinated with city agencies (NYPD, NYFD, DOT)







Ground Floor Usage – Retail

- Maximize ground floor retail
- More than half of total retail sf shall be at grade or above
- Minimum retail frontage required at key streets (80%)
- Continuous retail required on Church & Greenwich Streets
- Transparency requirements





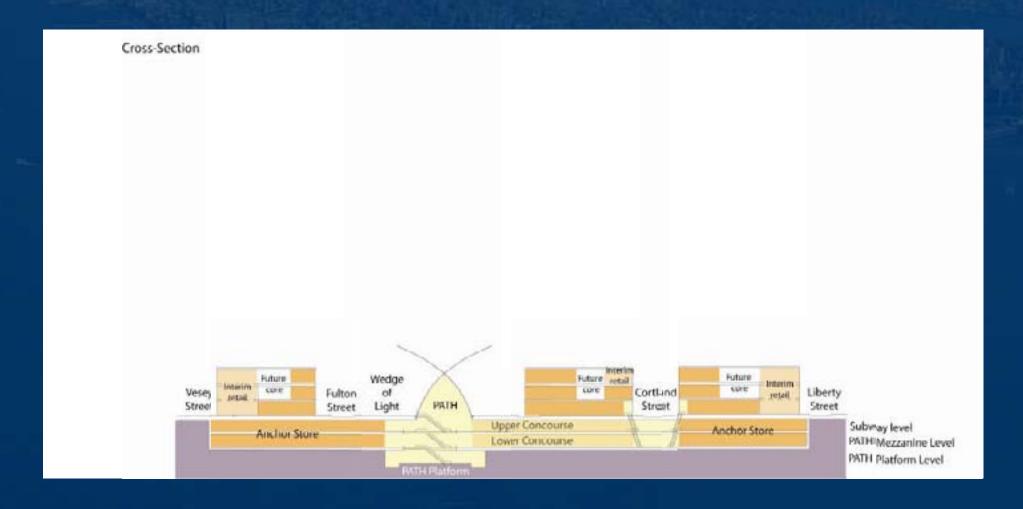
Ground Floor Usage – Office Lobbies

- 3rd Floor sky-lobbies required in towers 2, 3 & 4 to maximize ground floor retail
- Lobbies to be located on midblocks, not on corners



Ground Floor Usage – Office Lobbies

Time commercial construction to meet market requirements



Hotel and Conference Uses

- Minimum 600,000 sf hotel use and 150,000 sf conference center per original GPP should be retained
- The location of the hotel use should be flexible



Signage

- Discreet graphic standards for all retail signage
- Special controls for Greenwich Street across from the memorial plaza
- No signage permitted above 60'





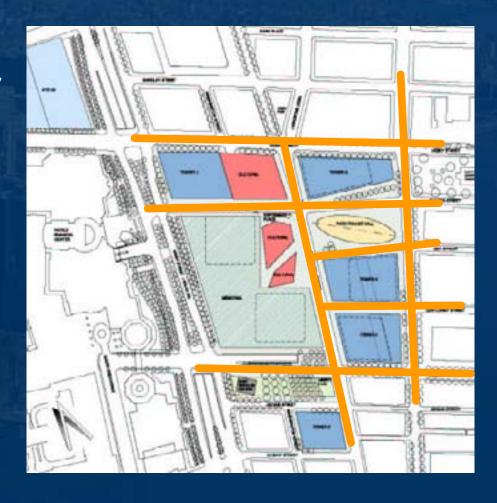






Street Grid

- All streets shall be open to both pedestrian and vehicular traffic and managed by City (including below-grade utilities)
 - Vesey
 - Fulton
 - Dey
 - Cortlandt
 - Liberty
 - Church
 - Greenwich



Bridges

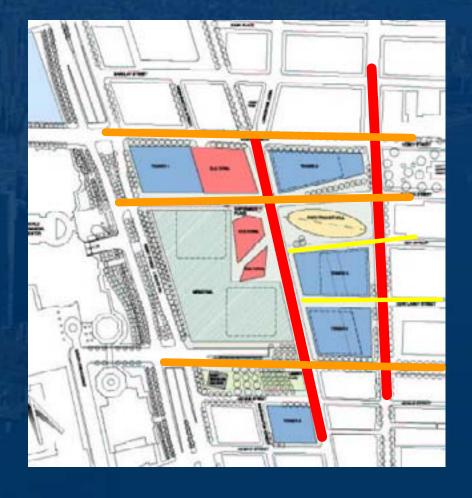
No bridges shall be allowed over any of the streets described in the GPP; including Dey and Cortlandt Streets



Street Widths and Use

```
Church
   3 traffic, 2 curb
Greenwich
   3 traffic, 1 curb, 1 bus
Vesey
   2 traffic, 1 or 2 curb
Fulton
   2 traffic, 1 curb
Dey
   1 traffic, 2 curb
Cortlandt
   1 traffic, 2 curb
Liberty
```

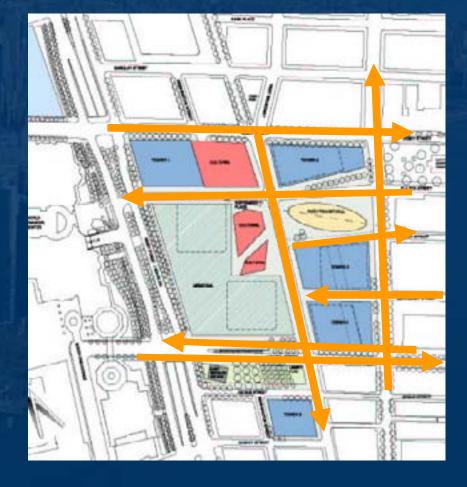
4 traffic, or 3 traffic & 2 curb



Street Directions

Church
Greenwich
Vesey
Fulton
Dey
Cortlandt
Liberty

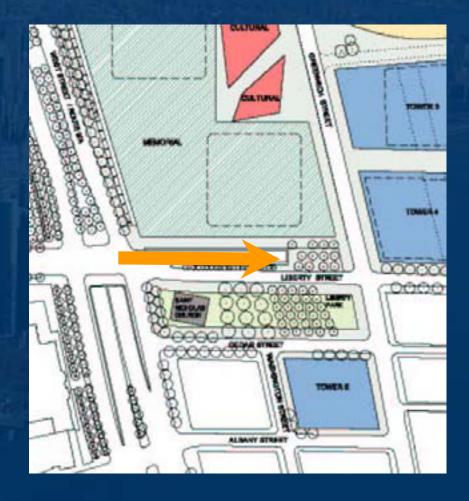
Northbound
Southbound
Eastbound
Westbound
Eastbound
Westbound
Two-ways





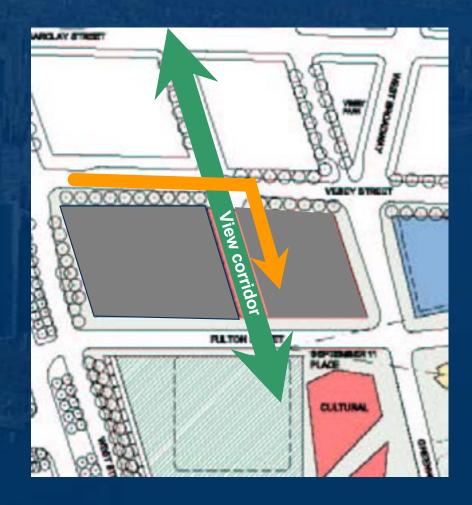
Servicing

- Relocate Liberty Street Ramp
- Provide two-way traffic on Liberty Street



Off-Street Parking

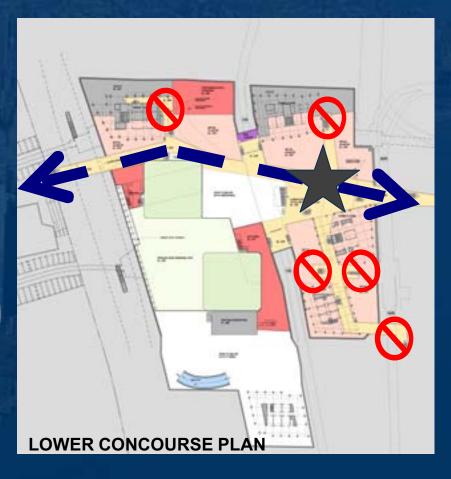
- Vesey Street ramp should be moved out of Washington Street view corridor
- Public Parking off hours for the cultural programs
- Bus parking shall be provided on site, not on Site 26 in BPC



Underground Concourses

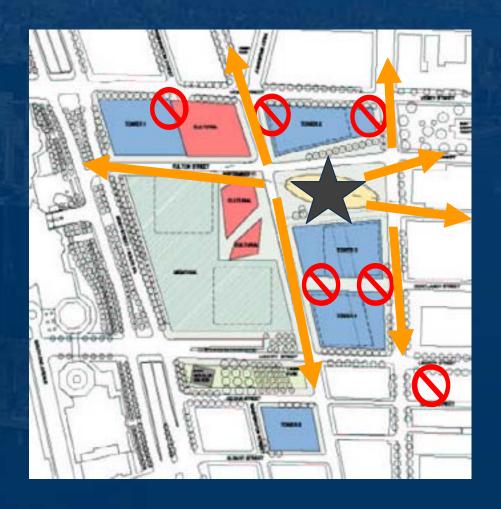
- Lower Level concourses are for transit connections
- East-West passenger flow should not be impeded
- North-South Concourse should be removed





Concourse Entrances at Street Level

- Connections to the sub-grade concourses must not siphon pedestrians off of the street
- Access points cannot be placed in any street
- Pedestrian flow should support at-grade retail
- Subway access must be accommodated



Public Agency Review Process

- Open space design review by Department of Parks and Recreation (DPR)
- Cultural Programs shall be developed and coordinated by the Department of Cultural Affairs (DCA)
- Ongoing urban design and site plan review process (DCP)
- Review and Approval of Design Guidelines (DCP)



Next Steps

- Draft Letter to be provided to the CPC on Friday, March 5th
- Follow up review session on Monday, March 8th with presentation and review of the Draft letter to the LMDC
- Letter to address the following topics:
 - Public realm and open space
 - Commercial and cultural program
 - Traffic and transportation
 - Infrastructure
 - On-going review process

